State College

TROPICAL DEPRESSION IDA BRIEFING

5:00 PM EDT Monday, August 30, 2021

What has changed: Updated rainfall totals & river forecasts Next Briefing: Tuesday, August 31, at 6am EDT

Disclaimer: The information contained within is time-sensitive. Do not use after 6:00am EDT Tuesday.



Tropical Depression Ida

- Heavy rainfall associated with Ida will result in a considerable risk of flash (rapid-onset) and river flooding Wednesday into Thursday.
- Widespread rainfall totals of 3-5" are expected across south-central PA with locally-higher amounts up to 7" possible.
- Several streams and creeks are expected to experience minor to moderate flooding, with a few locations possibly cresting above major flood stage late Thursday into Friday.
- No wind impacts are expected; tornado threat is very limited and confined to only extreme southern Pennsylvania and areas farther south.



Situation Overview

Tropical Depression Ida

Hazard		Impacts	Location	Timing
	Flooding Rain	Heavy rainfall with rates >1" per hour over several hours may result in rapid-onset urban and small stream flooding	All of Central PA, highest rainfall totals primarily along and south of I-80	Wednesday and Wednesday night
	River Flooding	Widespread rainfall totals of 3-5" with locally-higher amounts up to 7" will result in inundation flooding with adjacent road closures	Several-foot rises in all basins, with minor to moderate flooding in several small streams and tributaries; Major flooding possible in a few locations	Rivers begin rising Wednesday and crest Thursday - Friday

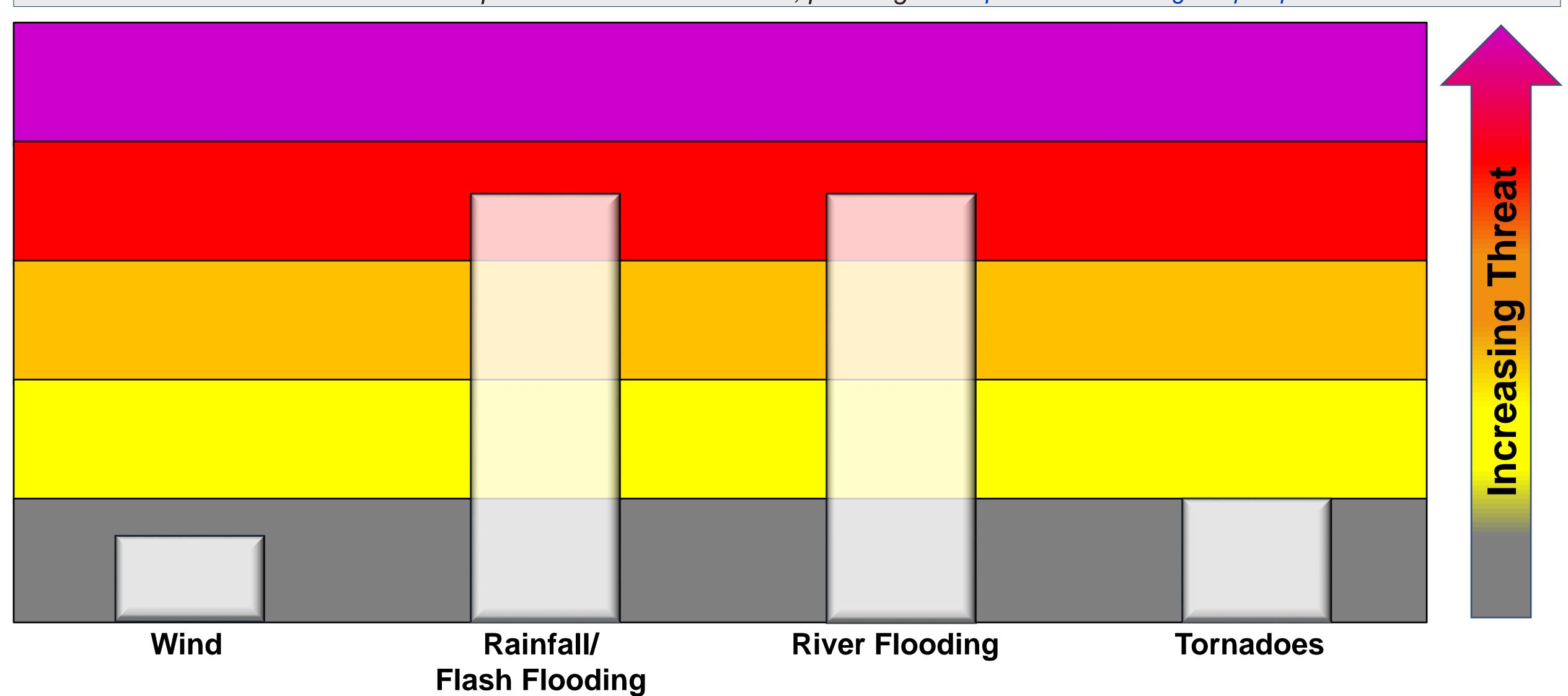
Last Updated: 8/30/2021 5:16 PM



Threat Levels

Tropical Depression Ida

For information on specific hazards in this area, please go to https://www.weather.gov/ctp/tropical

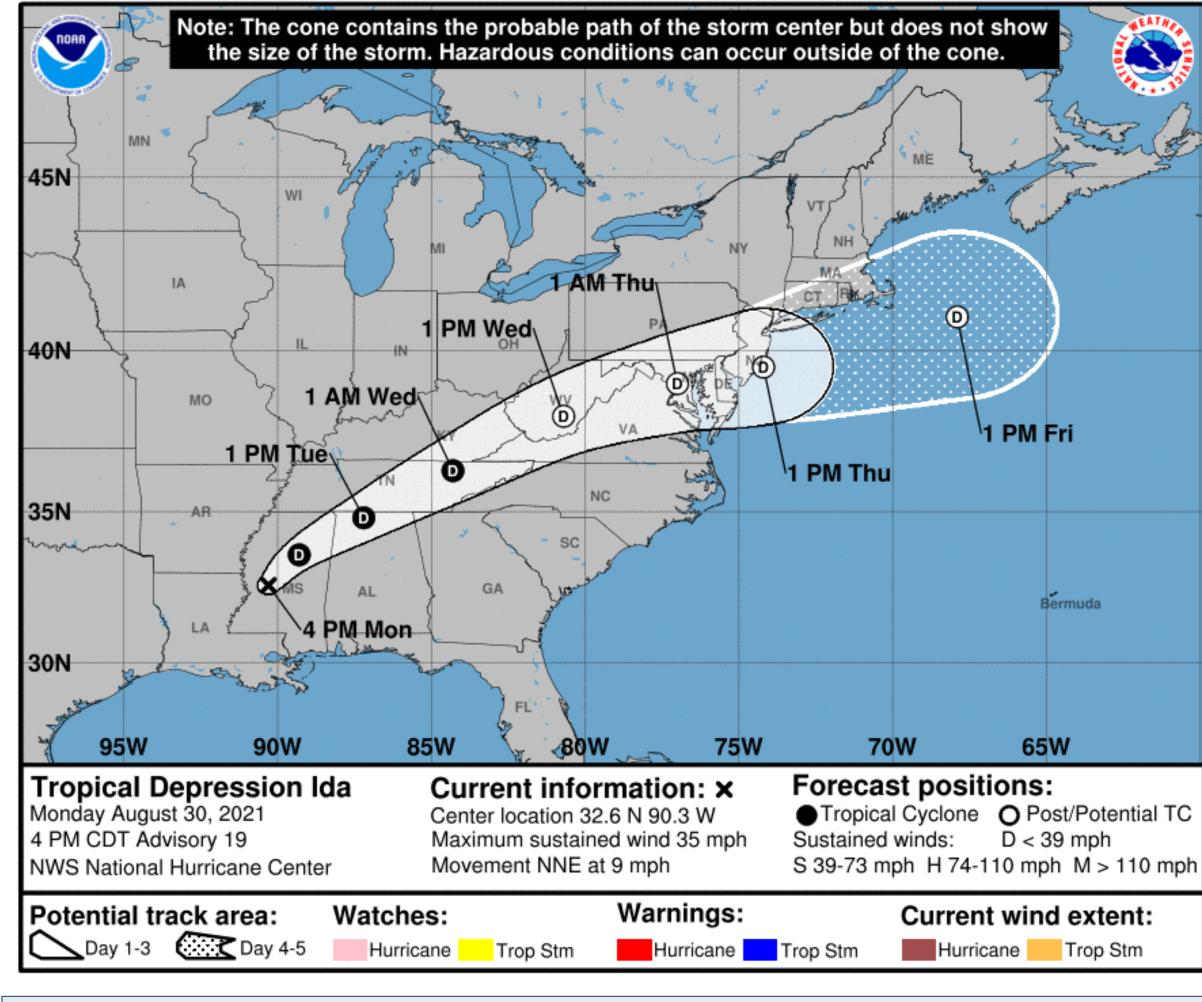


Last Updated: 8/30/2021 5:16 PM



Situation Overview

Tropical Depression Ida



NOTE: Do not focus on the exact track.

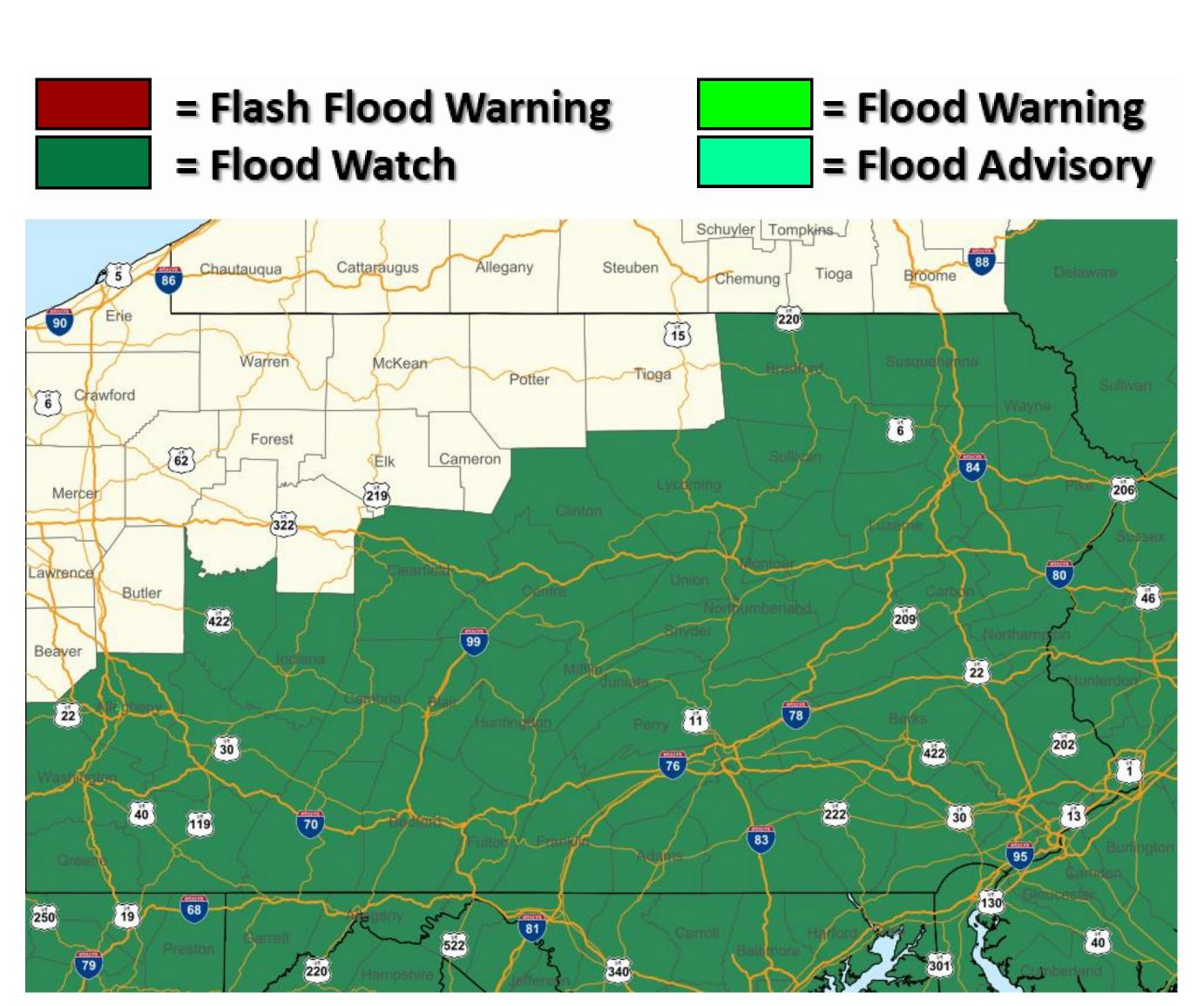
Impacts can occur well outside the area enclosed by the cone.

- Ida is forecast to move northeast through the Tennessee Valley on Tuesday and track to the south of Pennsylvania Wednesday night into Thursday morning.
- Significant rainfall accumulations are forecast with a considerable risk of flooding impacts focused over southcentral Pennsylvania.
- Rain will arrive in southwest PA late
 Tuesday night and exit eastern PA by
 Thursday morning.



Flood Watches/Warnings/Advisories

Tropical Depression Ida



 Flash Flood Watch issued for a portion of central Pennsylvania

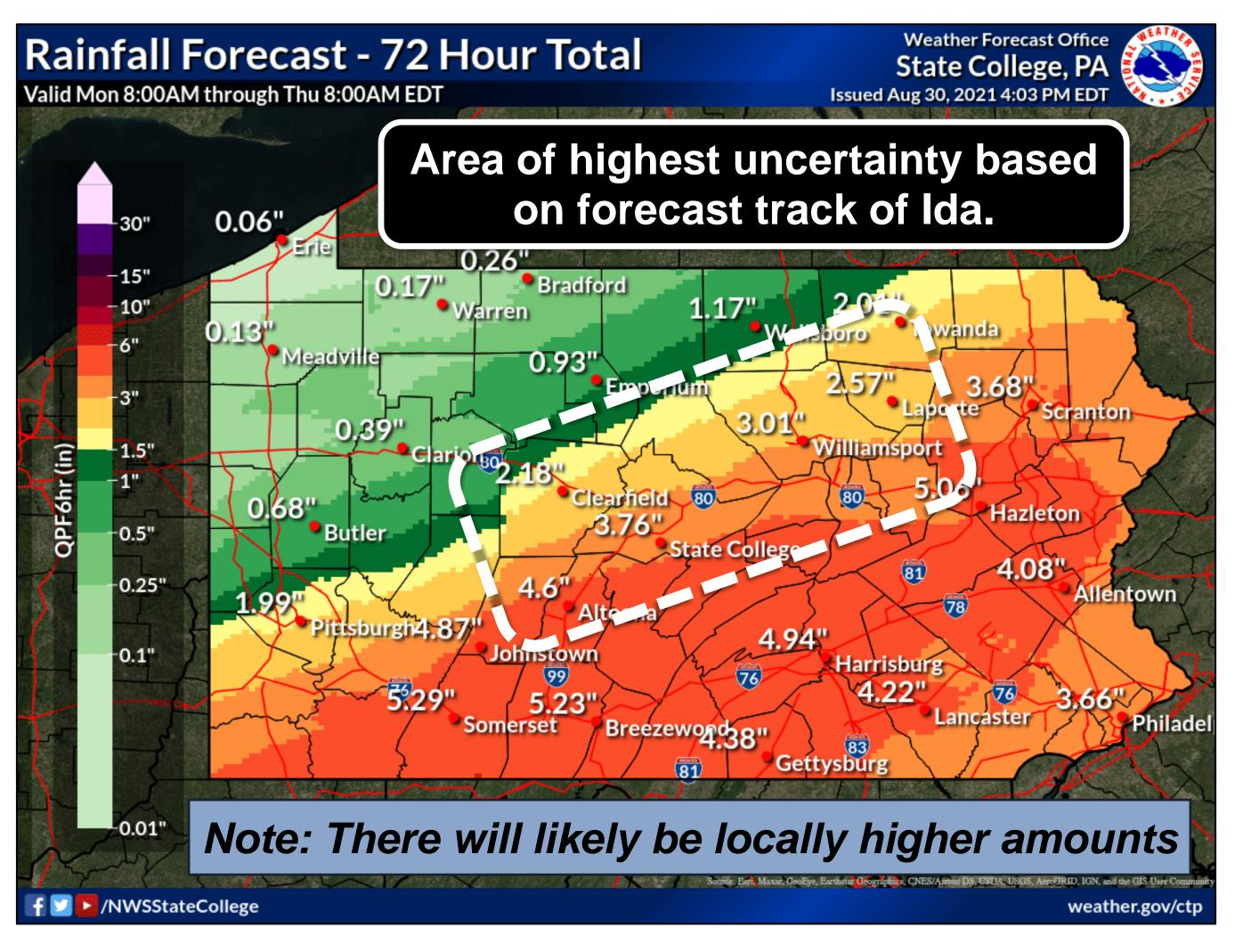
 Valid from 8AM Wednesday to 8AM Thursday

 Considerable river flooding also possible.



Expected Storm Total Rainfall

Tropical Depression Ida

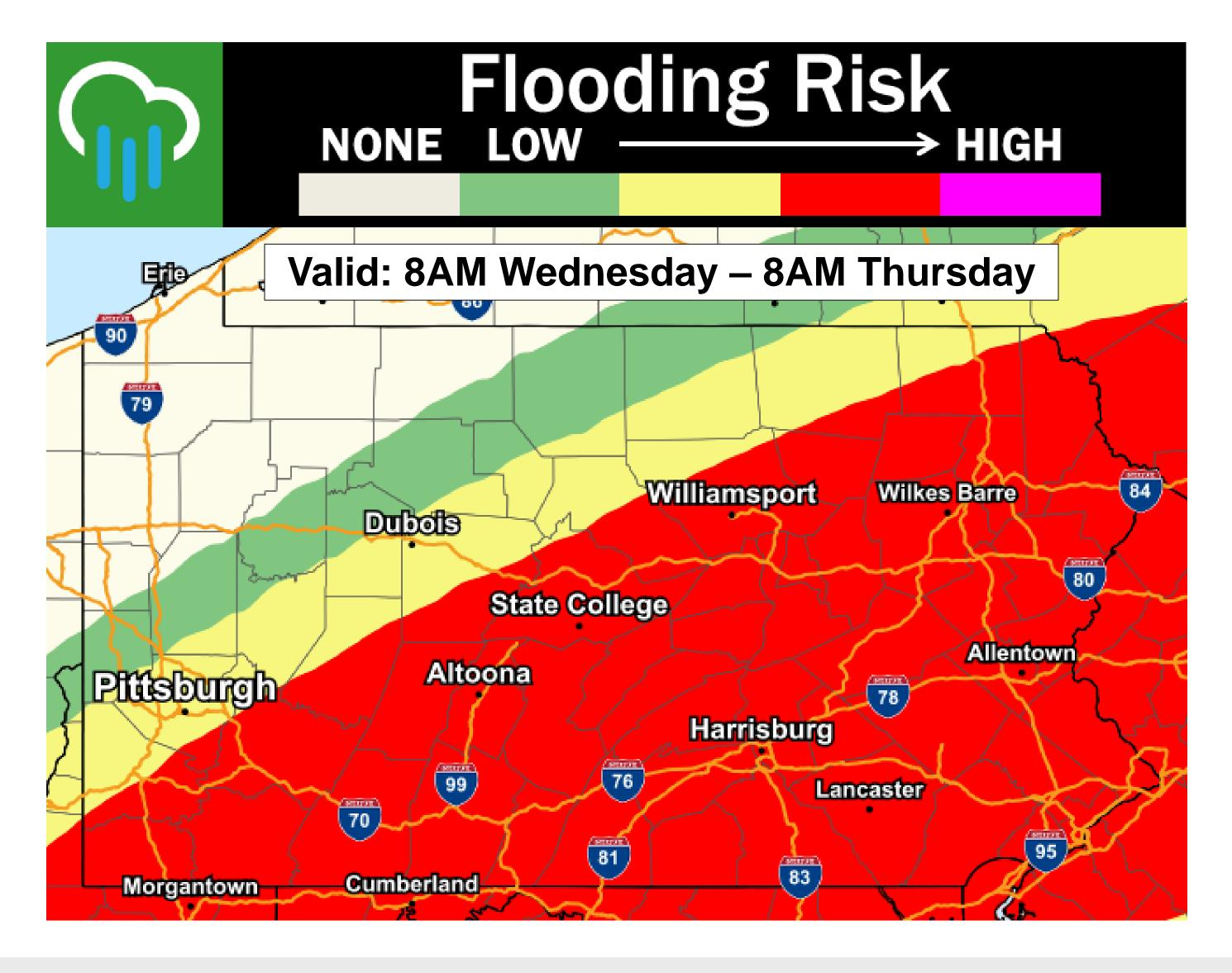


- Rainfall totals of 3-5+ inches are forecast late Tuesday night through early Thursday morning for most of central and southern PA.
- Locally higher amounts up to 7" are possible across the southern tier of central PA.
- The heaviest rainfall is expected Wednesday-Wednesday night.
- There will be a tight gradient on the northern edge of the rainfall footprint.



Excessive Rainfall Outlook

Tropical Depression Ida

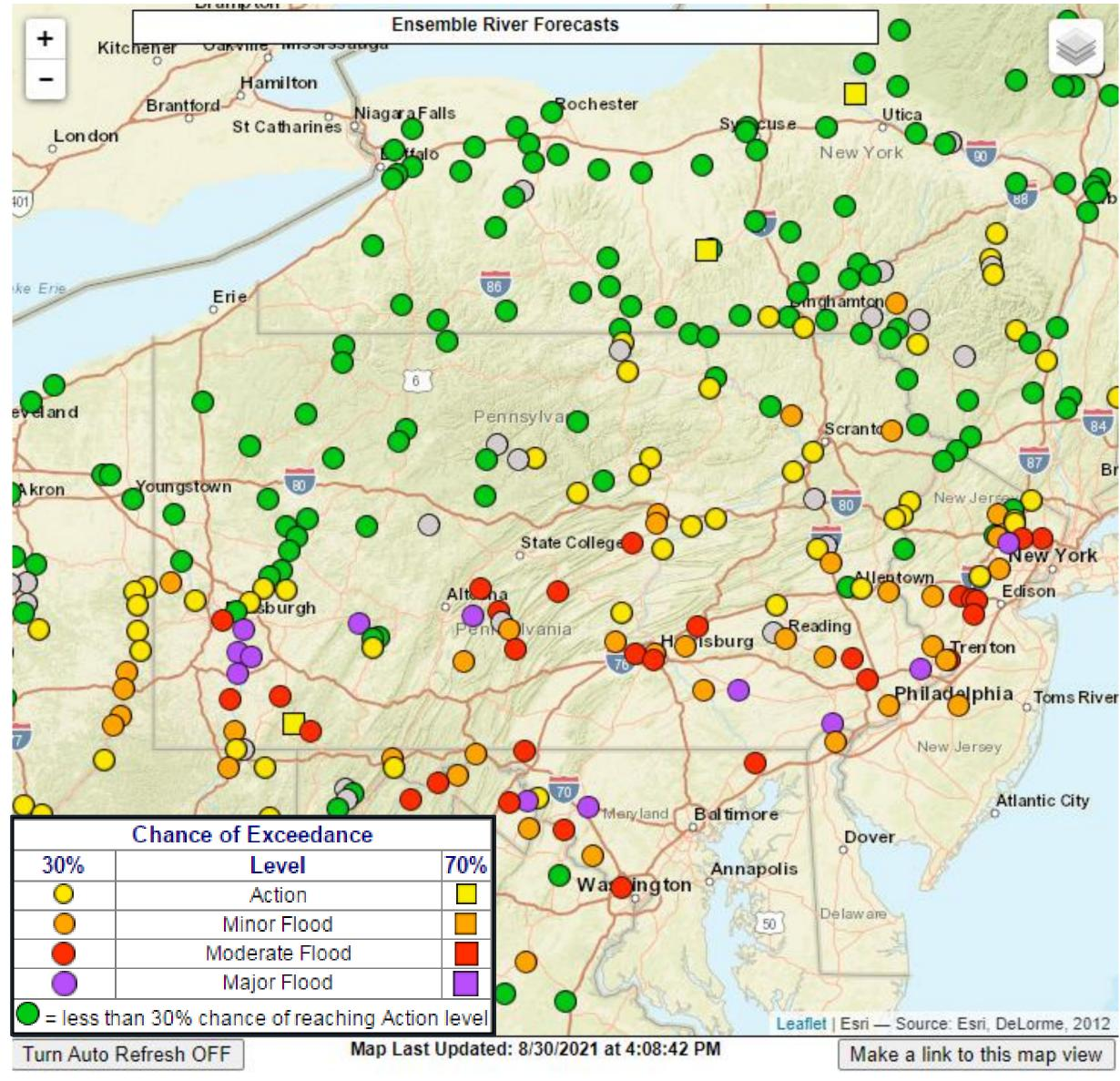


- Areas highlighted in red have the greatest risk for flash (rapid-onset) flooding on Wednesday.
- The risk area has shifted slightly northward compared to previous forecasts.
- Urban areas and fasterresponding small streams will be the most vulnerable to flash flooding issues.

SEATHER SERVICE

Potential for River Flooding

Tropical Depression Ida



- Widespread several foot rises on rivers and creeks expected this week, resulting in minor to moderate flooding along many small streams and tributaries. Major flooding may occur in a few locations.
- Rivers will crest late Thursday Friday and then fall through the weekend.
- River points highlighted yellow, orange, red, and purple (left) may crest at action, minor, moderate, and major flood stage respectively.

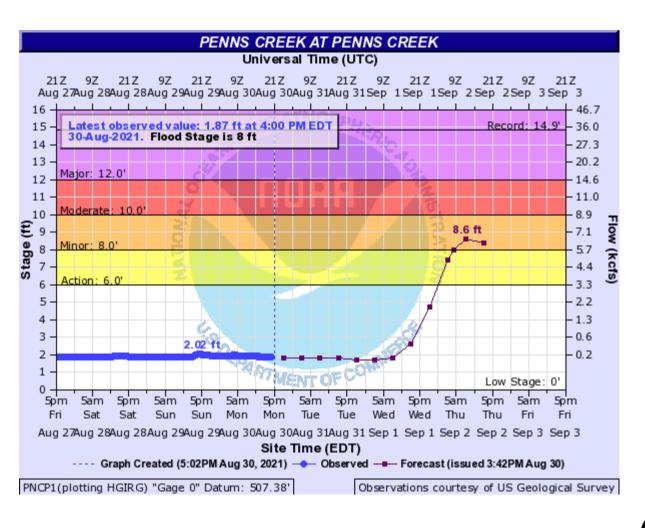
Click here for the latest river forecasts




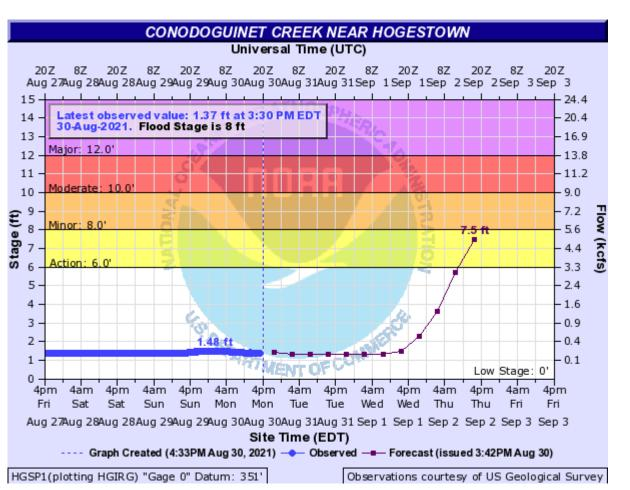
River Forecasts

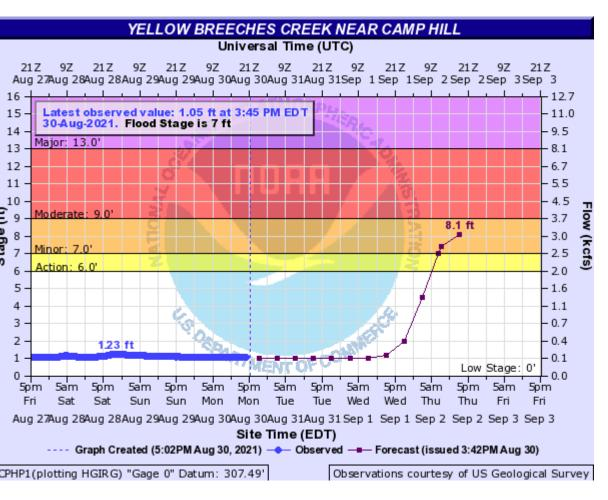
Tropical Depression Ida

NOTE: Crests will likely occur beyond the current forecast timeframe.

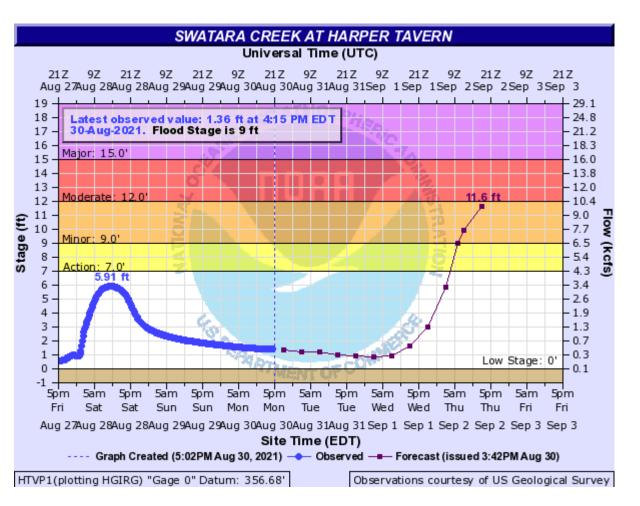


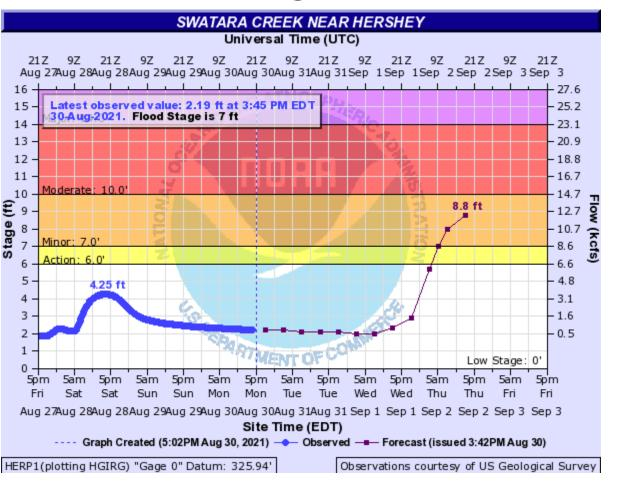


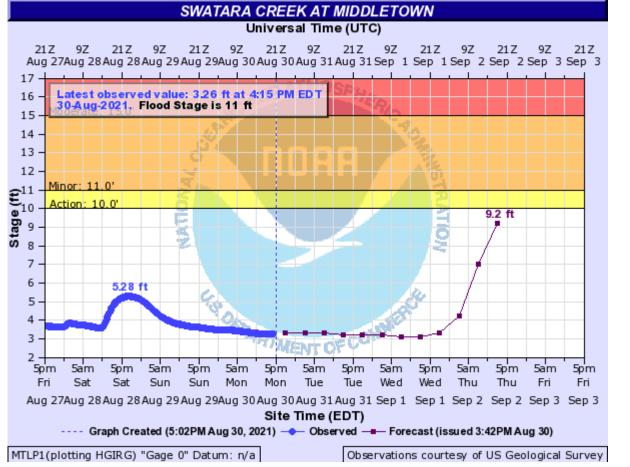


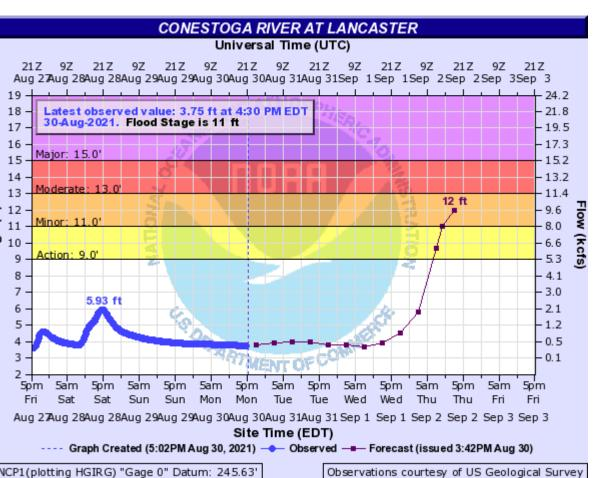


Click on image to see current river stage and forecast









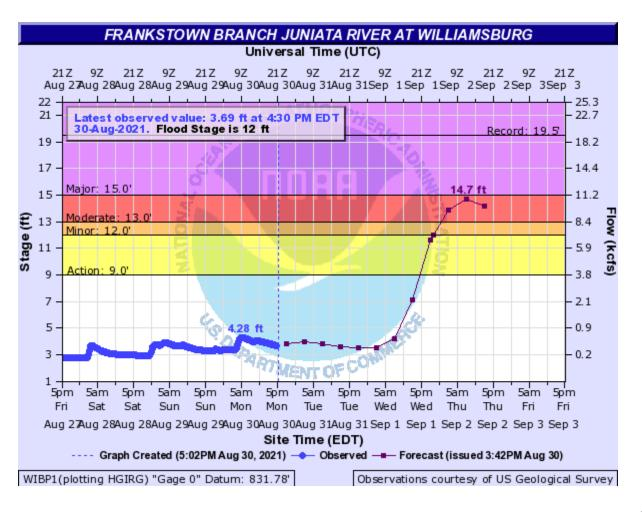
Lower Susquehanna River Basin Tributaries

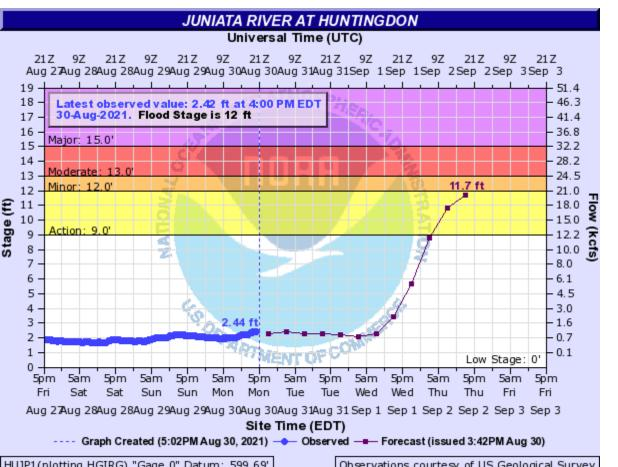


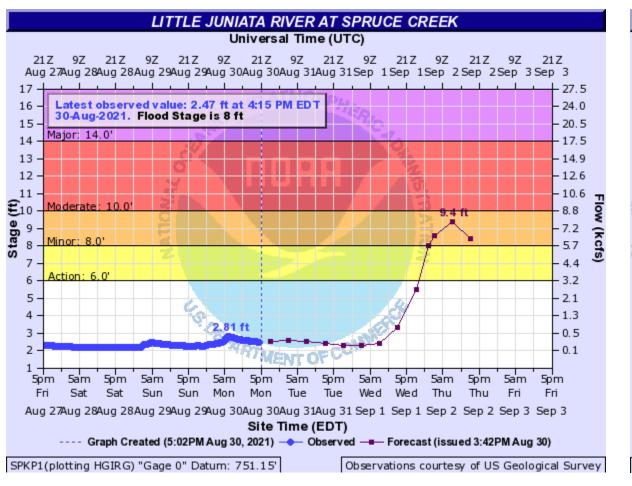
River Forecasts

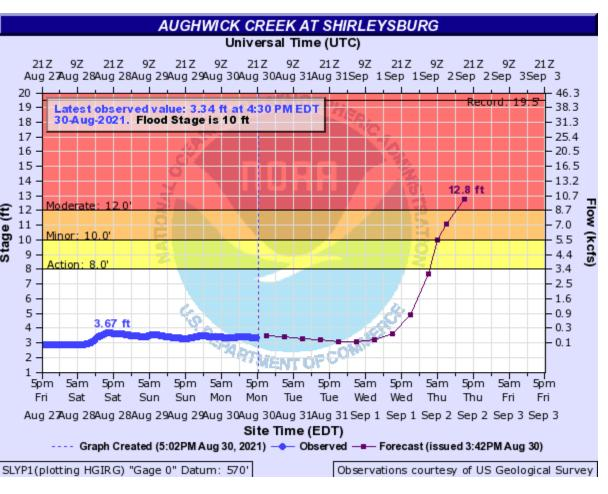
Tropical Depression Ida

NOTE: Crests will likely occur beyond the current forecast timeframe.

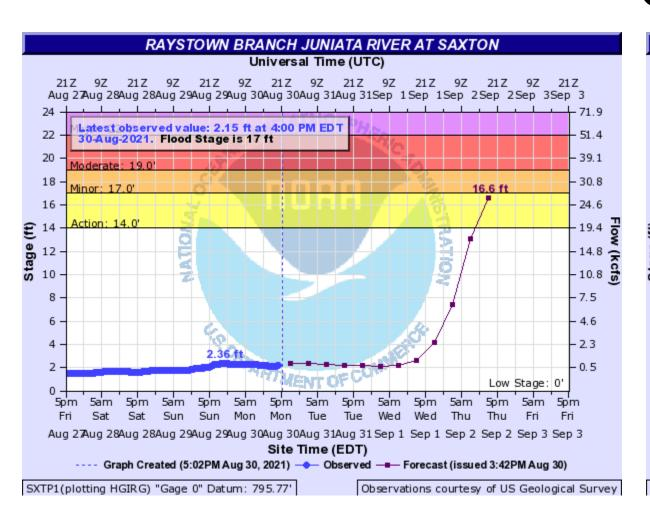


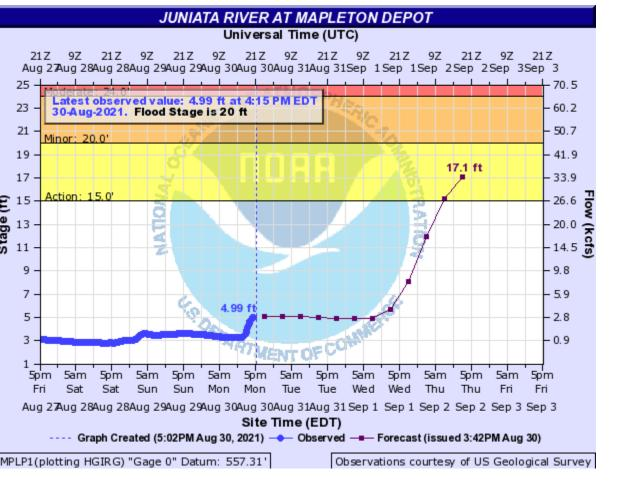


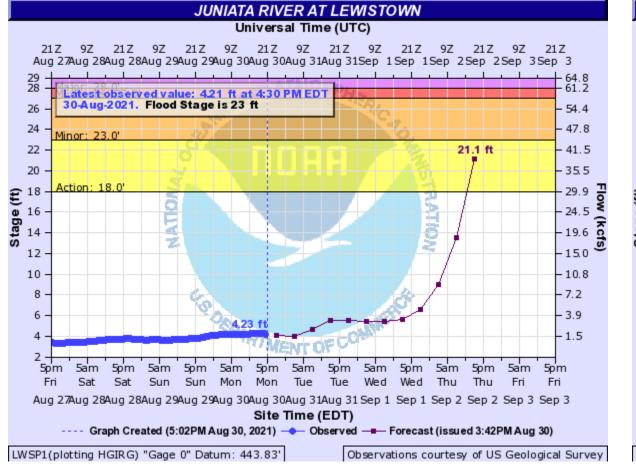


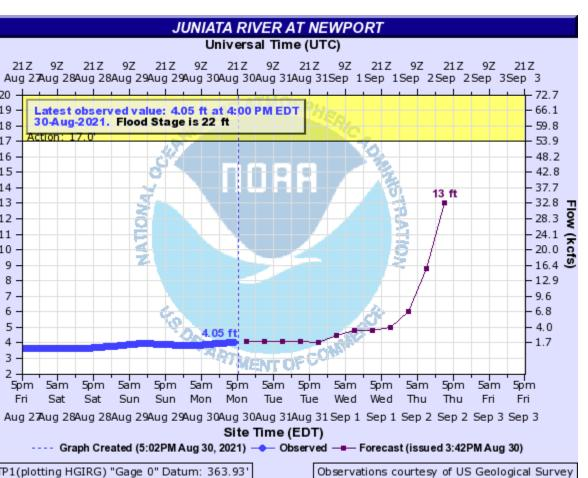


Click on image to see current river stage and forecast









Juniata River Basin



Confidence is HIGH that the event will occur Confidence is MODERATE regarding impacts



Heavy rainfall with accumulations of 3-5"+ are expected, especially along and south of I-80. Local amounts of up to 7" are possible. The highest uncertainty exists along the I-80 corridor, where a slight shift in the track of Ida may result in higher/lower totals and thus greater/less flood risk.



Flash flooding likely Wednesday and Wednesday night as heavy rainfall associated with the remnants of Ida track to the south of Pennsylvania.

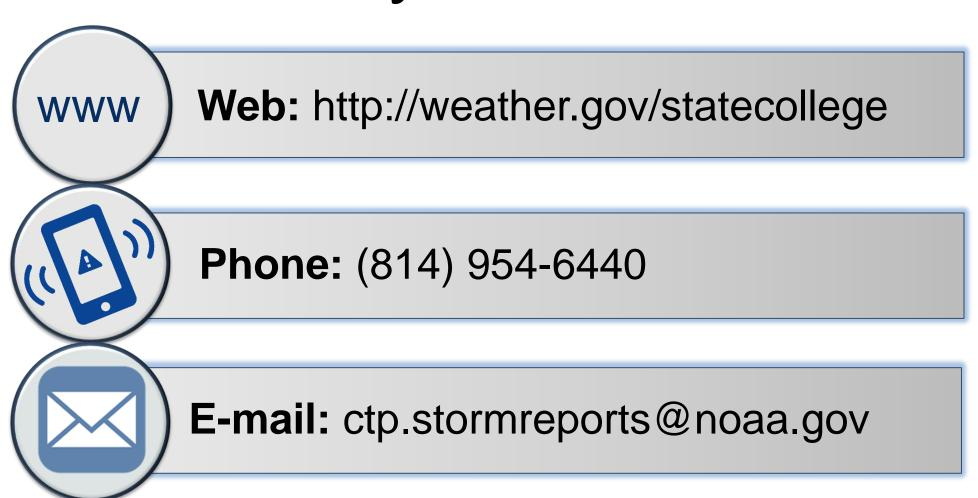


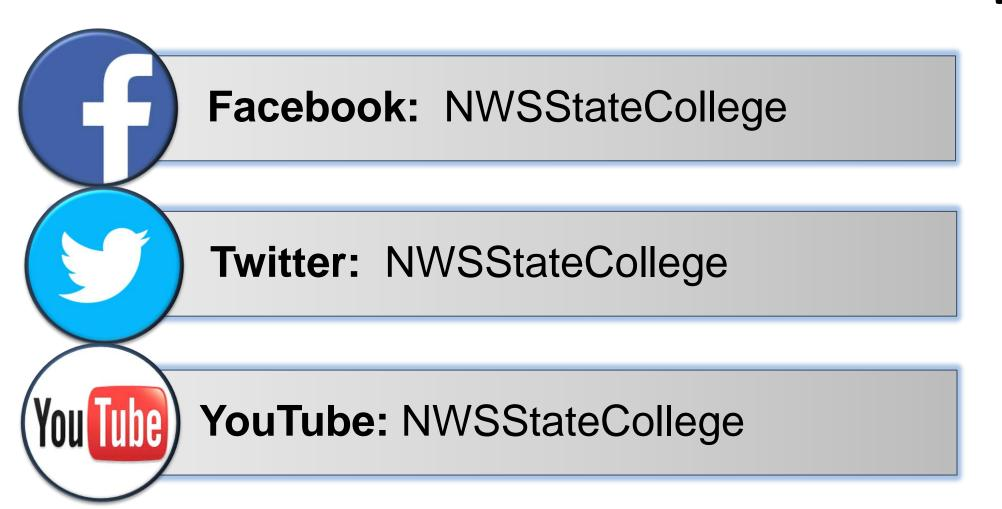
Considerable river flooding is also expected. Minor to moderate river flooding expected along small streams and tributaries. Major flooding cannot be ruled out in a few locations.



Next Briefing: By Tuesday at 6:00 AM EDT Method: Email

EMs: check your email for info about a webinar at 1PM Tuesday.





For the latest graphics and information go to: www.weather.gov/ctp/briefing